

Directions to Ipswich Haven Marina by Car

Marina Address

Ipswich Haven Marina.

New Cut West.

Ipswich IP3 0EA

Note – Please refer to attached maps, as some Satnavs' take you to the wrong place.

Map on Sheet 3.

- 1) Leave the A14 at Junction 56 and take the A137 signposted Ipswich.
- 2) At the bottom of the hill take the 1st exit off the roundabout (Wherstead Road).
- 3) After the roundabout, keep in the left hand lane.
- 4) At the roundabout take the 2nd exit (Hawes Street).
- 5) At the roundabout take the 2nd exit (Hawes Street).
- 6) At the roundabout take the 1st exit (Vernon Street).

Map on Sheet 4.

- 1) At the traffic lights use the right hand lane.
- 2) Keep in the right hand lane over the bridge.
- 3) At the roundabout take the 3rd exit (all the way round).
- 4) Turn immediately left into St Peters Wharf.
- 5) Turn left into marina entrance.

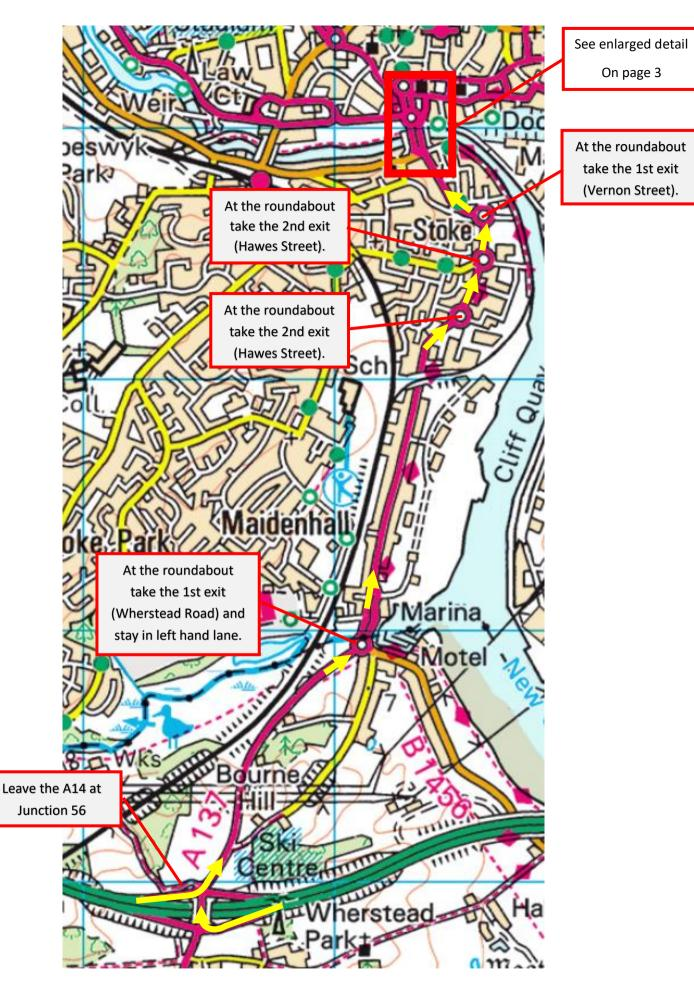
Map on sheet 5.

- 1) On entering the marina, you will come to a barrier. Enter the code provided on the keypad on the right.
- 2) Once through the barrier, follow the road.
- 3) Leave the Fairline building on your right.
- 4) Leave the Spirit Yachts building on your right.
- 5) Arrive in the car park.
- 6) The boats are moored on pontoon FF

[Type here]



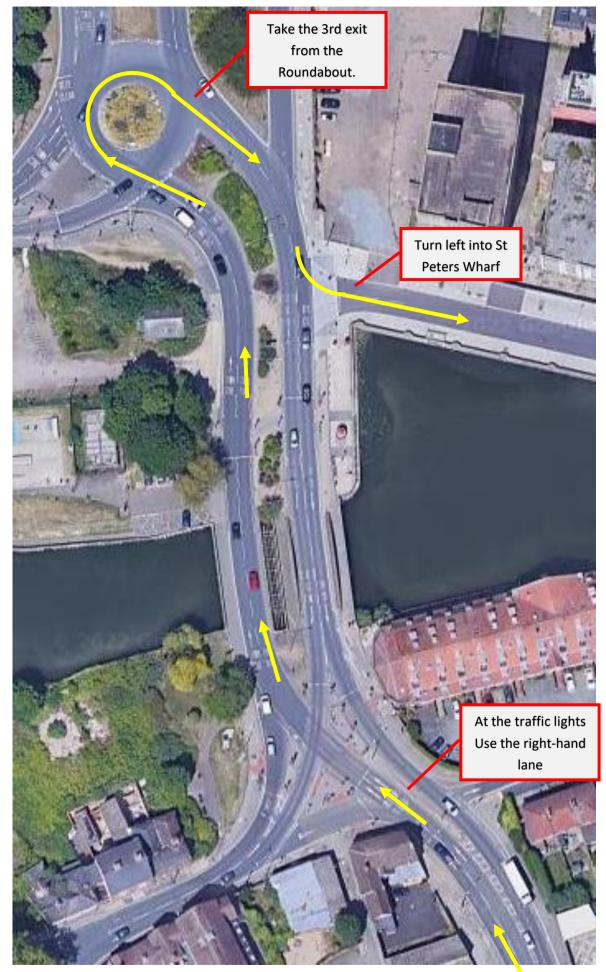




[Type here]







[Type here]



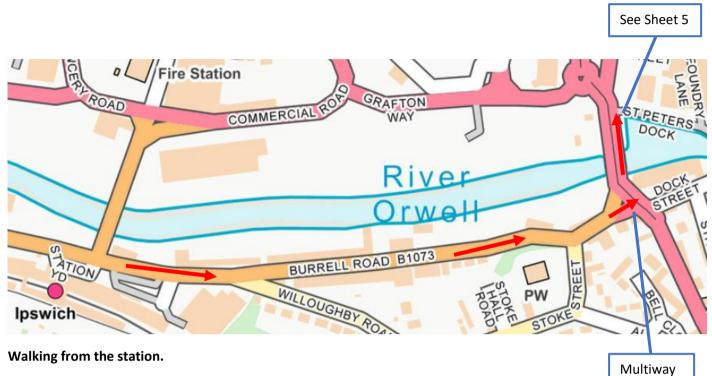




[Type here]







It is approximately one mile from Ipswich Station to where the boats are moored.

Directions.

- Turn right out of the station and follow Burrell Road until you reach the multiway pedestrian crossing.
- Cross over on to the far side of the two lane road and cross the bridge over the river.
- On arrival at St Peters Wharf, follow the instructions on page 5 of this document.

[Type here]



Tolken, The Lane, West Mersea, Colchester, Essex CO5 8NT Tel: 01206 385071 Email: sailing@offshore.org.uk www.offshore.org.uk Registered Charity No. 1035015



Pedestrian Crossing